AYLESFORD PLACE NEIGHBORHOOD ASSOCIATION

Tallest Trees


PINE TREE





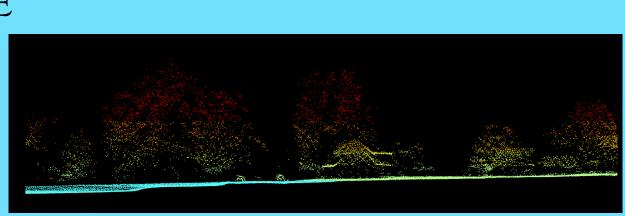
GINKGO TREE

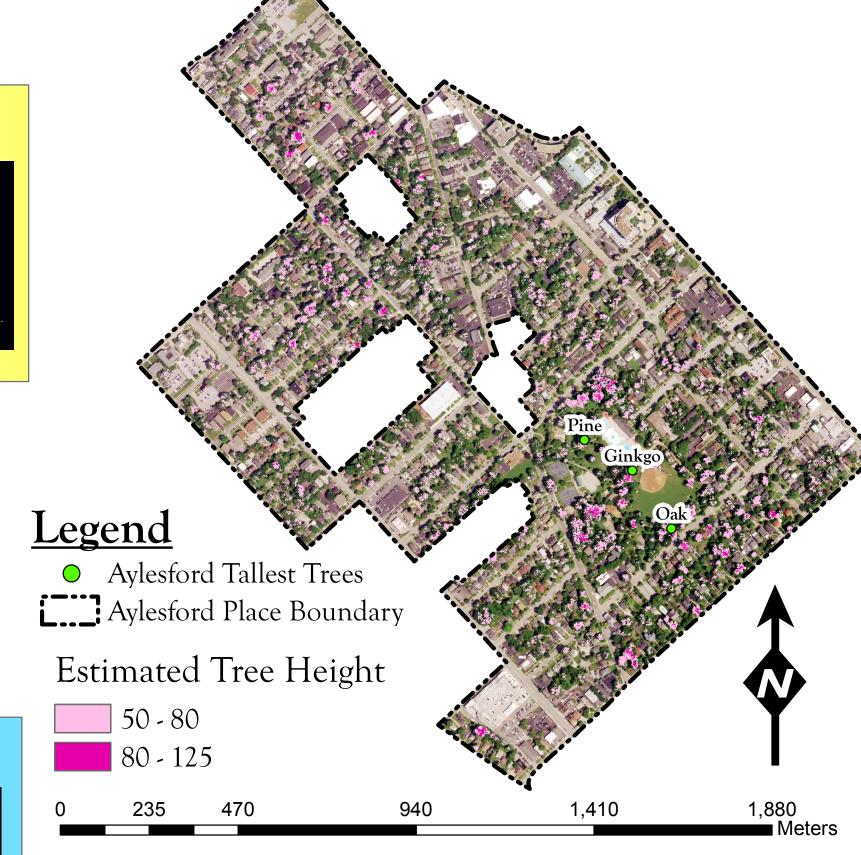




OAK TREE







Spatial data acquired from:

- 1) Lexington's Open Data Portal (https://data.lexingtonky.gov).
- 2) "Urban Tree Canopy Assessment and Planting Plan" created by the LFUCG and Davey Resource Group, October 2013.
- 3) National Agricultural Imagery Program (NAIP), 2014 edition, downloaded from the REST web service at (http://kyraster.ky.gov/arcgis/rest/services).
- 4) Lidar data from Kentucky Aerial Photography and Elevation Data program, Kentucky from above, 2013 (http://kygeonet.ky.gov/kyfromabove).